
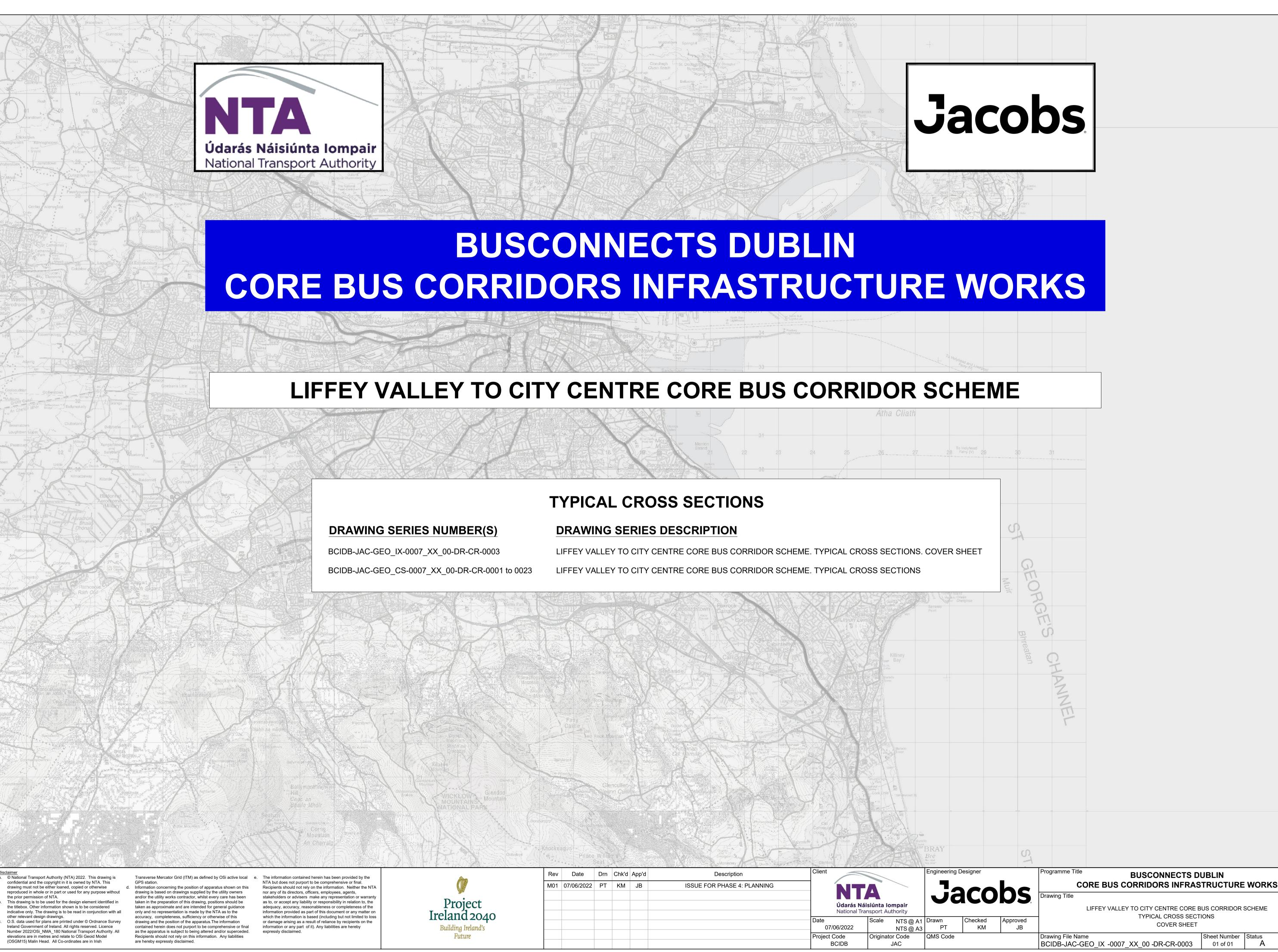
Typical Cross Sections







DO NOT SCALE USE FIGURED DIMENSIONS ONLY

TYPICAL CROSS SECTION A-A FONTHILL ROAD

LOCATED ON GA MAP 04 DRAWING REF: BCIDB-JAC-GEO_GA-0007_XX_00-DR-CR-0004

ADDITIONAL PROPOSED SCHEME INFORMATION IS AVAILABLE ON THE DRAWING SERIES PROVIDED WITHIN VOLUME III OF THE ENVIRONMENTAL

IMPACT ASSESSMENT REPORT (EIAR). WHERE PROPERTY LINE ADJUSTMENTS ARE PROPOSED, NEW BOUNDARY WALLS ARE PROPOSED TO MATCH EXISTING UNLESS OTHERWISE DETERMINED IN CONSULTATION WITH THE LANDOWNER.

n. © National Transport Authority (NTA) 2022. This drawing is confidential and the copyright in it is owned by NTA. This drawing must not be either loaned, copied or otherwise reproduced in whole or in part or used for any purpose without the prior permission of NTA.

This drawing is to be used for the design element identified in the titlebox. Other information shown is to be considered indicative only. The drawing is to be read in conjunction with all other relevant design drawings. O.S. data used for plans are printed under © Ordnance Survey Ireland Government of Ireland. All rights reserved. Licence Number 2022/OSi_NMA_180 National Transport Authority. All elevations are in metres and relate to OSi Geoid Model (OSGM15) Malin Head. All Co-ordinates are in Irish

GPS station. d. Information concerning the position of apparatus shown on this drawing is based on drawings supplied by the utility owners and/or the utility works contractor, whilst every care has been taken in the preparation of this drawing, positions should be

taken as approximate and are intended for general guidance only and no representation is made by the NTA as to the accuracy, completeness, sufficiency or otherwise of this drawing and the position of the apparatus. The information contained herein does not purport to be comprehensive or final as the apparatus is subject to being altered and/or superceded. Recipients should not rely on this information. Any liabilities are hereby expressly disclaimed.

Transverse Mercator Grid (ITM) as defined by OSi active local e. The information contained herein has been provided by the NTA but does not purport to be comprehensive or final. Recipients should not rely on the information. Neither the NTA nor any of its directors, officers, employees, agents, stakeholders or advisers make any representation or warranty as to, or accept any liability or responsibility in relation to, the adequacy, accuracy, reasonableness or completeness of the information provided as part of this document or any matter on which the information is based (including but not limited to loss or damage arising as a result of reliance by recipients on the information or any part of it). Any liabilities are hereby expressly disclaimed.

Project
Ireland 2040
Building Ireland's Future

Client	Description	App'd	Chk'd	Drn	Date	Rev
N'	ISSUE FOR PHASE 4: PLANNING	JB	KM	PT	07/06/2022	M01
Údará						
Nation						
Date 07/06/2022						
Project Code						

Údarás Náisiúnta Iompair National Transport Authority Scale 1:50 @ A1 Drawn Checked Approved

PT

QMS Code

KM

Drawing File Name

BUSCONNECTS DUBLIN CORE BUS CORRIDORS INFRASTRUCTURE WORKS LIFFEY VALLEY TO CITY CENTRE CORE BUS CORRIDOR SCHEME TYPICAL CROSS SECTIONS

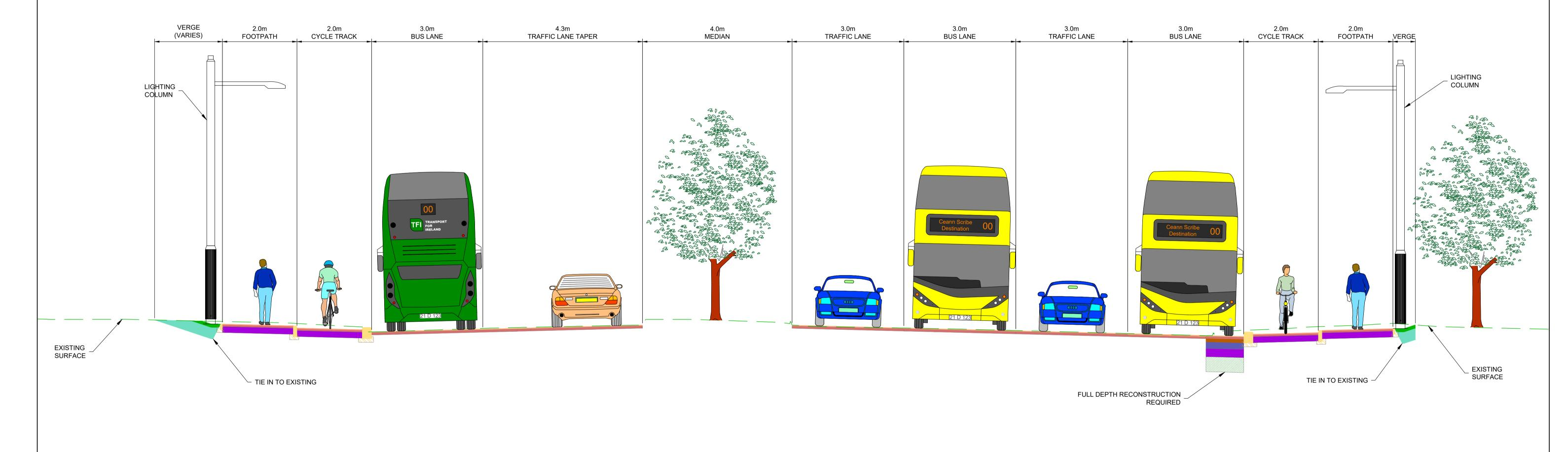
BCIDB-JAC-GEO_CS-0007_XX_00 -DR-CR-0001

Sheet Number | Status

01 of 23

1:100 @ A3

Originator Code



TYPICAL CROSS SECTION B-B FONTHILL ROAD

LOCATED ON GA MAP 05 DRAWING REF: BCIDB-JAC-GEO_GA-0007_XX_00-DR-CR-0005

- ADDITIONAL PROPOSED SCHEME INFORMATION IS AVAILABLE ON THE DRAWING SERIES PROVIDED WITHIN VOLUME III OF THE ENVIRONMENTAL
- IMPACT ASSESSMENT REPORT (EIAR). WHERE PROPERTY LINE ADJUSTMENTS ARE PROPOSED, NEW BOUNDARY WALLS ARE PROPOSED TO MATCH EXISTING UNLESS OTHERWISE DETERMINED IN CONSULTATION WITH THE LANDOWNER.
- Disclaimer
 a. © National Transport Authority (NTA) 2022. This drawing is confidential and the copyright in it is owned by NTA. This drawing must not be either loaned, copied or otherwise reproduced in whole or in part or used for any purpose without the prior permission of NTA.
- This drawing is to be used for the design element identified in the titlebox. Other information shown is to be considered indicative only. The drawing is to be read in conjunction with all other relevant design drawings. O.S. data used for plans are printed under © Ordnance Survey Ireland Government of Ireland. All rights reserved. Licence Number 2022/OSi_NMA_180 National Transport Authority. All elevations are in metres and relate to OSi Geoid Model (OSGM15) Malin Head. All Co-ordinates are in Irish
- GPS station. d. Information concerning the position of apparatus shown on this drawing is based on drawings supplied by the utility owners and/or the utility works contractor, whilst every care has been
- taken in the preparation of this drawing, positions should be taken as approximate and are intended for general guidance only and no representation is made by the NTA as to the accuracy, completeness, sufficiency or otherwise of this drawing and the position of the apparatus. The information contained herein does not purport to be comprehensive or final as the apparatus is subject to being altered and/or superceded. Recipients should not rely on this information. Any liabilities

are hereby expressly disclaimed.

Transverse Mercator Grid (ITM) as defined by OSi active local e. The information contained herein has been provided by the NTA but does not purport to be comprehensive or final. Recipients should not rely on the information. Neither the NTA nor any of its directors, officers, employees, agents, stakeholders or advisers make any representation or warranty as to, or accept any liability or responsibility in relation to, the adequacy, accuracy, reasonableness or completeness of the information provided as part of this document or any matter on which the information is based (including but not limited to loss or damage arising as a result of reliance by recipients on the information or any part of it). Any liabilities are hereby expressly disclaimed.

Project
Ireland 2040
Building Ireland's
Future

Client	Description	App'd	Chk'd	Drn	Date	Rev
N	ISSUE FOR PHASE 4: PLANNING	JB	KM	PT	07/06/2022	M01
Údará						
Nation						
Date 07/06/2022						
Project Code						

			Engineering D	esigner	
NT	A		Ja	CO	bs
Údarás Nái National Trai					
	Scale	1·50 @ A1	Drawn	Checked	Approve

KM

Drawing File Name

BUSCONNECTS DUBLIN CORE BUS CORRIDORS INFRASTRUCTURE WORKS LIFFEY VALLEY TO CITY CENTRE CORE BUS CORRIDOR SCHEME TYPICAL CROSS SECTIONS

BCIDB-JAC-GEO_CS-0007_XX_00 -DR-CR-0002

Sheet Number | Status

02 of 23

1:100 @ A3

Originator Code

TYPICAL CROSS SECTION C-C COLDCUT ROAD

LOCATED ON GA MAP 05 DRAWING REF: BCIDB-JAC-GEO_GA-0007_XX_00-DR-CR-0005

ADDITIONAL PROPOSED SCHEME INFORMATION IS AVAILABLE ON THE DRAWING SERIES PROVIDED WITHIN VOLUME III OF THE ENVIRONMENTAL

IMPACT ASSESSMENT REPORT (EIAR). WHERE PROPERTY LINE ADJUSTMENTS ARE PROPOSED, NEW BOUNDARY WALLS ARE PROPOSED TO MATCH EXISTING UNLESS OTHERWISE DETERMINED IN CONSULTATION WITH THE LANDOWNER.

n. © National Transport Authority (NTA) 2022. This drawing is confidential and the copyright in it is owned by NTA. This drawing must not be either loaned, copied or otherwise reproduced in whole or in part or used for any purpose without the prior permission of NTA.

This drawing is to be used for the design element identified in the titlebox. Other information shown is to be considered indicative only. The drawing is to be read in conjunction with all other relevant design drawings. O.S. data used for plans are printed under © Ordnance Survey Ireland Government of Ireland. All rights reserved. Licence Number 2022/OSi_NMA_180 National Transport Authority. All elevations are in metres and relate to OSi Geoid Model (OSGM15) Malin Head. All Co-ordinates are in Irish

GPS station. d. Information concerning the position of apparatus shown on this drawing is based on drawings supplied by the utility owners and/or the utility works contractor, whilst every care has been

taken in the preparation of this drawing, positions should be taken as approximate and are intended for general guidance only and no representation is made by the NTA as to the accuracy, completeness, sufficiency or otherwise of this drawing and the position of the apparatus. The information contained herein does not purport to be comprehensive or final as the apparatus is subject to being altered and/or superceded. Recipients should not rely on this information. Any liabilities

are hereby expressly disclaimed.

Transverse Mercator Grid (ITM) as defined by OSi active local e. The information contained herein has been provided by the NTA but does not purport to be comprehensive or final. Recipients should not rely on the information. Neither the NTA nor any of its directors, officers, employees, agents, stakeholders or advisers make any representation or warranty as to, or accept any liability or responsibility in relation to, the adequacy, accuracy, reasonableness or completeness of the information provided as part of this document or any matter on which the information is based (including but not limited to loss or damage arising as a result of reliance by recipients on the information or any part of it). Any liabilities are hereby expressly disclaimed.

Project
Ireland 2040
Building Ireland's
Future

Client	Description	App'd	Chk'd	Drn	Date	Rev
N'	ISSUE FOR PHASE 4: PLANNING	JB	KM	PT	07/06/2022	M01
Údará						
Nation						
Date 07/06/2022						
Project Code						

Údarás Náisiúnta Iompair National Transport Authority Scale 1:50 @ A1 Drawn

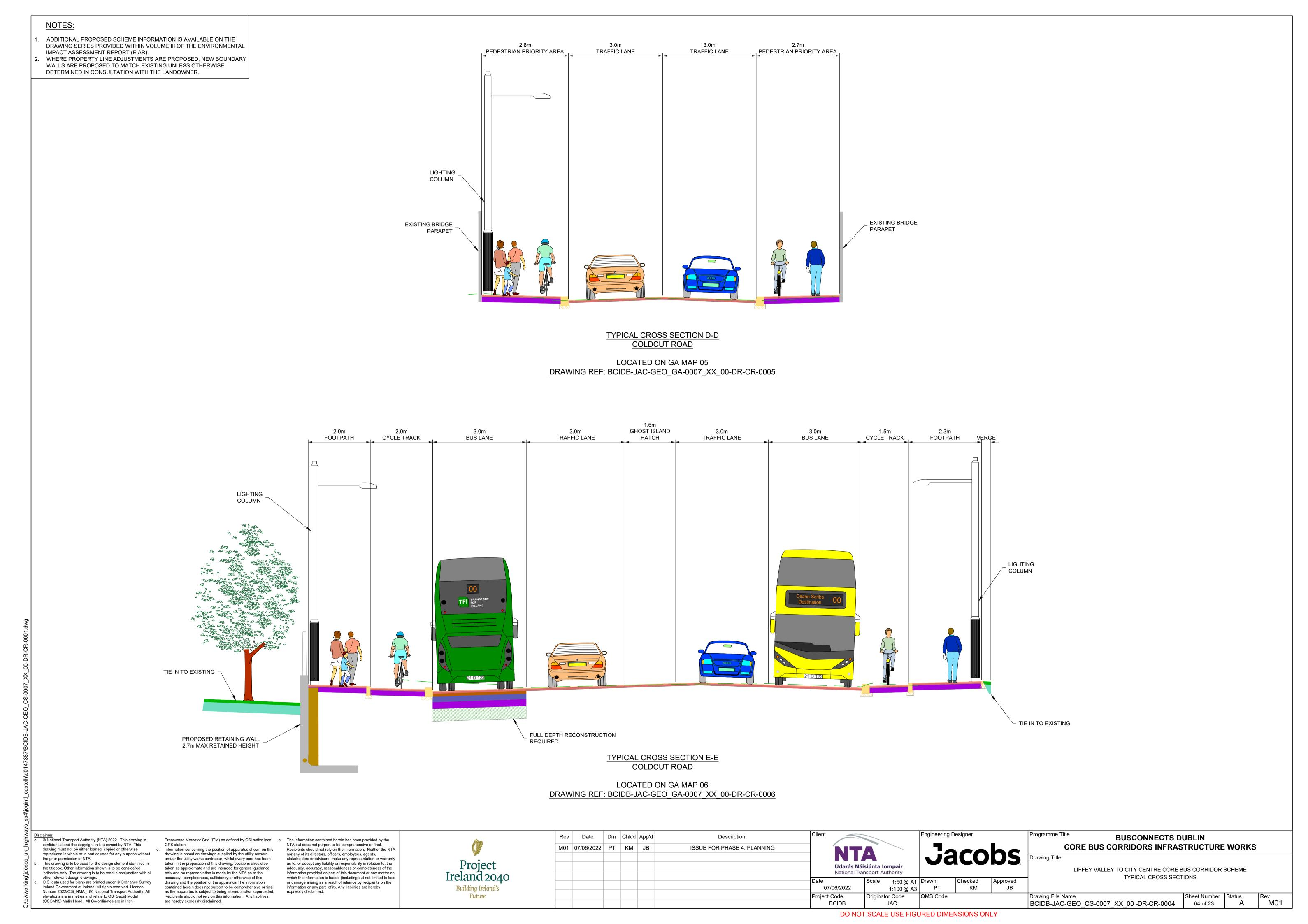
QMS Code

Checked Approved PT KM 1:100 @ A3

BUSCONNECTS DUBLIN CORE BUS CORRIDORS INFRASTRUCTURE WORKS LIFFEY VALLEY TO CITY CENTRE CORE BUS CORRIDOR SCHEME TYPICAL CROSS SECTIONS

Sheet Number Status Drawing File Name BCIDB-JAC-GEO_CS-0007_XX_00 -DR-CR-0003 03 of 23

Originator Code



TYPICAL CROSS SECTION F-F BALLYFERMOT ROAD

LOCATED ON GA MAP 08 DRAWING REF: BCIDB-JAC-GEO_GA-0007_XX_00-DR-CR-0008

ADDITIONAL PROPOSED SCHEME INFORMATION IS AVAILABLE ON THE DRAWING SERIES PROVIDED WITHIN VOLUME III OF THE ENVIRONMENTAL

IMPACT ASSESSMENT REPORT (EIAR). WHERE PROPERTY LINE ADJUSTMENTS ARE PROPOSED, NEW BOUNDARY WALLS ARE PROPOSED TO MATCH EXISTING UNLESS OTHERWISE DETERMINED IN CONSULTATION WITH THE LANDOWNER.

Disclaimer
a. © National Transport Authority (NTA) 2022. This drawing is confidential and the copyright in it is owned by NTA. This drawing must not be either loaned, copied or otherwise reproduced in whole or in part or used for any purpose without the prior permission of NTA. This drawing is to be used for the design element identified in the titlebox. Other information shown is to be considered

indicative only. The drawing is to be read in conjunction with all other relevant design drawings. O.S. data used for plans are printed under © Ordnance Survey Ireland Government of Ireland. All rights reserved. Licence Number 2022/OSi_NMA_180 National Transport Authority. All elevations are in metres and relate to OSi Geoid Model (OSGM15) Malin Head. All Co-ordinates are in Irish

GPS station. d. Information concerning the position of apparatus shown on this drawing is based on drawings supplied by the utility owners and/or the utility works contractor, whilst every care has been

are hereby expressly disclaimed.

taken in the preparation of this drawing, positions should be taken as approximate and are intended for general guidance only and no representation is made by the NTA as to the accuracy, completeness, sufficiency or otherwise of this drawing and the position of the apparatus. The information contained herein does not purport to be comprehensive or final as the apparatus is subject to being altered and/or superceded. Recipients should not rely on this information. Any liabilities

Transverse Mercator Grid (ITM) as defined by OSi active local e. The information contained herein has been provided by the NTA but does not purport to be comprehensive or final. Recipients should not rely on the information. Neither the NTA nor any of its directors, officers, employees, agents, stakeholders or advisers make any representation or warranty as to, or accept any liability or responsibility in relation to, the adequacy, accuracy, reasonableness or completeness of the information provided as part of this document or any matter on which the information is based (including but not limited to loss or damage arising as a result of reliance by recipients on the information or any part of it). Any liabilities are hereby expressly disclaimed.

Project Ireland 2040
11 Clanu 2040
Building Ireland's
Future

Client	Description	App'd	Chk'd	Drn	Date	Rev
N'	ISSUE FOR PHASE 4: PLANNING	JB	KM	PT	07/06/2022	M01
Údará						
Nation						
Date 07/06/2022						
Project Code						

Údarás Náisiúnta Iompair National Transport Authority Scale 1:50 @ A1 Drawn Checked Approved

PT

QMS Code

KM

BUSCONNECTS DUBLIN CORE BUS CORRIDORS INFRASTRUCTURE WORKS

LIFFEY VALLEY TO CITY CENTRE CORE BUS CORRIDOR SCHEME TYPICAL CROSS SECTIONS

Drawing File Name Sheet Number | Status BCIDB-JAC-GEO_CS-0007_XX_00 -DR-CR-0005 05 of 23

1:100 @ A3

Originator Code

TYPICAL CROSS SECTION G-G BALLYFERMOT ROAD

LOCATED ON GA MAP 09 DRAWING REF: BCIDB-JAC-GEO GA-0007 XX 00-DR-CR-0009

ADDITIONAL PROPOSED SCHEME INFORMATION IS AVAILABLE ON THE DRAWING SERIES PROVIDED WITHIN VOLUME III OF THE ENVIRONMENTAL IMPACT ASSESSMENT REPORT (EIAR).

WHERE PROPERTY LINE ADJUSTMENTS ARE PROPOSED, NEW BOUNDARY WALLS ARE PROPOSED TO MATCH EXISTING UNLESS OTHERWISE DETERMINED IN CONSULTATION WITH THE LANDOWNER.

n. © National Transport Authority (NTA) 2022. This drawing is confidential and the copyright in it is owned by NTA. This drawing must not be either loaned, copied or otherwise reproduced in whole or in part or used for any purpose without the prior permission of NTA. This drawing is to be used for the design element identified in the titlebox. Other information shown is to be considered

indicative only. The drawing is to be read in conjunction with all other relevant design drawings. O.S. data used for plans are printed under © Ordnance Survey Ireland Government of Ireland. All rights reserved. Licence Number 2022/OSi_NMA_180 National Transport Authority. All elevations are in metres and relate to OSi Geoid Model (OSGM15) Malin Head. All Co-ordinates are in Irish

Transverse Mercator Grid (ITM) as defined by OSi active local e. The information contained herein has been provided by the GPS station. d. Information concerning the position of apparatus shown on this drawing is based on drawings supplied by the utility owners and/or the utility works contractor, whilst every care has been

are hereby expressly disclaimed.

taken in the preparation of this drawing, positions should be taken as approximate and are intended for general guidance only and no representation is made by the NTA as to the accuracy, completeness, sufficiency or otherwise of this drawing and the position of the apparatus. The information contained herein does not purport to be comprehensive or final as the apparatus is subject to being altered and/or superceded. Recipients should not rely on this information. Any liabilities

NTA but does not purport to be comprehensive or final. Recipients should not rely on the information. Neither the NTA nor any of its directors, officers, employees, agents, stakeholders or advisers make any representation or warranty as to, or accept any liability or responsibility in relation to, the adequacy, accuracy, reasonableness or completeness of the information provided as part of this document or any matter on which the information is based (including but not limited to loss or damage arising as a result of reliance by recipients on the information or any part of it). Any liabilities are hereby expressly disclaimed.



Client	Description	App'd	Chk'd	Drn	Date	Rev
N	ISSUE FOR PHASE 4: PLANNING	JB	KM	PT	07/06/2022	M01
Údará Nation						
Date 07/06/2022						
Project Code						

Údarás Náisiúnta Iompair National Transport Authority Scale 1:50 @ A1 Drawn

QMS Code

Checked Approved PT KM 1:100 @ A3

Drawing File Name

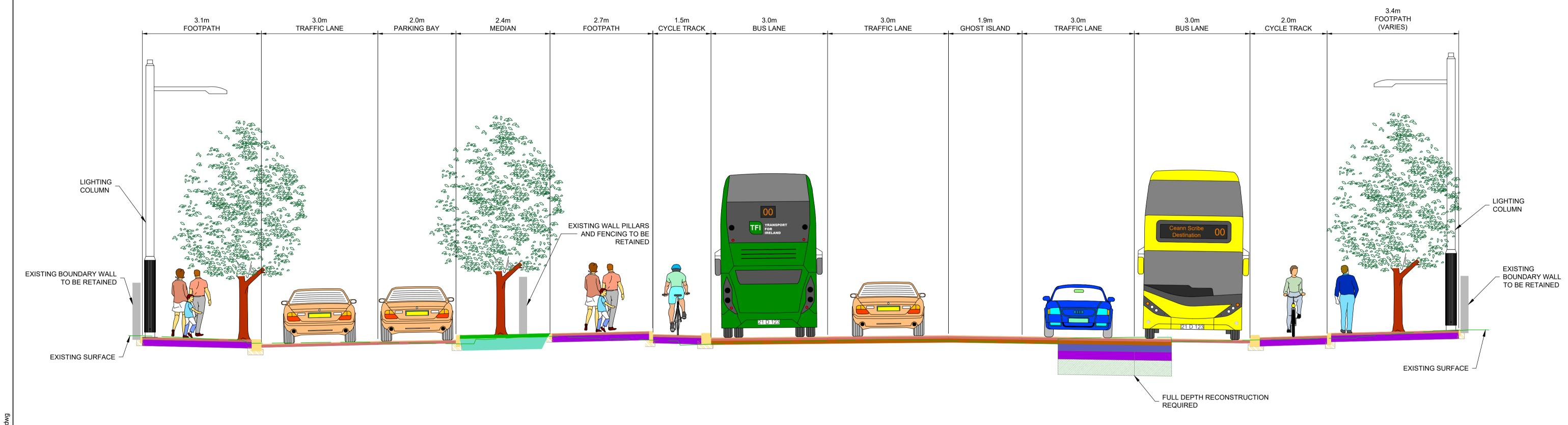
BUSCONNECTS DUBLIN CORE BUS CORRIDORS INFRASTRUCTURE WORKS LIFFEY VALLEY TO CITY CENTRE CORE BUS CORRIDOR SCHEME TYPICAL CROSS SECTIONS

BCIDB-JAC-GEO CS-0007_XX_00 -DR-CR-0006

Sheet Number Status

06 of 23

Originator Code



TYPICAL CROSS SECTION H-H BALLYFERMOT ROAD

LOCATED ON GA MAP 10 DRAWING REF: BCIDB-JAC-GEO_GA-0007_XX_00-DR-CR-0010

ADDITIONAL PROPOSED SCHEME INFORMATION IS AVAILABLE ON THE DRAWING SERIES PROVIDED WITHIN VOLUME III OF THE ENVIRONMENTAL

IMPACT ASSESSMENT REPORT (EIAR). WHERE PROPERTY LINE ADJUSTMENTS ARE PROPOSED, NEW BOUNDARY WALLS ARE PROPOSED TO MATCH EXISTING UNLESS OTHERWISE DETERMINED IN CONSULTATION WITH THE LANDOWNER.

Disclaimer
a. © National Transport Authority (NTA) 2022. This drawing is confidential and the copyright in it is owned by NTA. This drawing must not be either loaned, copied or otherwise reproduced in whole or in part or used for any purpose without the prior permission of NTA. the titlebox. Other information shown is to be considered

(OSGM15) Malin Head. All Co-ordinates are in Irish

This drawing is to be used for the design element identified in indicative only. The drawing is to be read in conjunction with all other relevant design drawings. O.S. data used for plans are printed under © Ordnance Survey Ireland Government of Ireland. All rights reserved. Licence Number 2022/OSi_NMA_180 National Transport Authority. All elevations are in metres and relate to OSi Geoid Model

Transverse Mercator Grid (ITM) as defined by OSi active local e. The information contained herein has been provided by the GPS station. d. Information concerning the position of apparatus shown on this drawing is based on drawings supplied by the utility owners and/or the utility works contractor, whilst every care has been taken in the preparation of this drawing, positions should be taken as approximate and are intended for general guidance

Recipients should not rely on this information. Any liabilities

are hereby expressly disclaimed.

NTA but does not purport to be comprehensive or final. Recipients should not rely on the information. Neither the NTA nor any of its directors, officers, employees, agents, stakeholders or advisers make any representation or warranty as to, or accept any liability or responsibility in relation to, the adequacy, accuracy, reasonableness or completeness of the information provided as part of this document or any matter on only and no representation is made by the NTA as to the which the information is based (including but not limited to loss accuracy, completeness, sufficiency or otherwise of this drawing and the position of the apparatus. The information or damage arising as a result of reliance by recipients on the information or any part of it). Any liabilities are hereby contained herein does not purport to be comprehensive or final as the apparatus is subject to being altered and/or superceded. expressly disclaimed.



Client	Description	App'd	Chk'd	Drn	Date	Rev
	ISSUE FOR PHASE 4: PLANNING	JB	KM	PT	07/06/2022	M01
Údará Natior						
Date 07/06/2022						
Project Code						

Údarás Náisiúnta Iompair National Transport Authority Scale 1:50 @ A1 Drawn

QMS Code

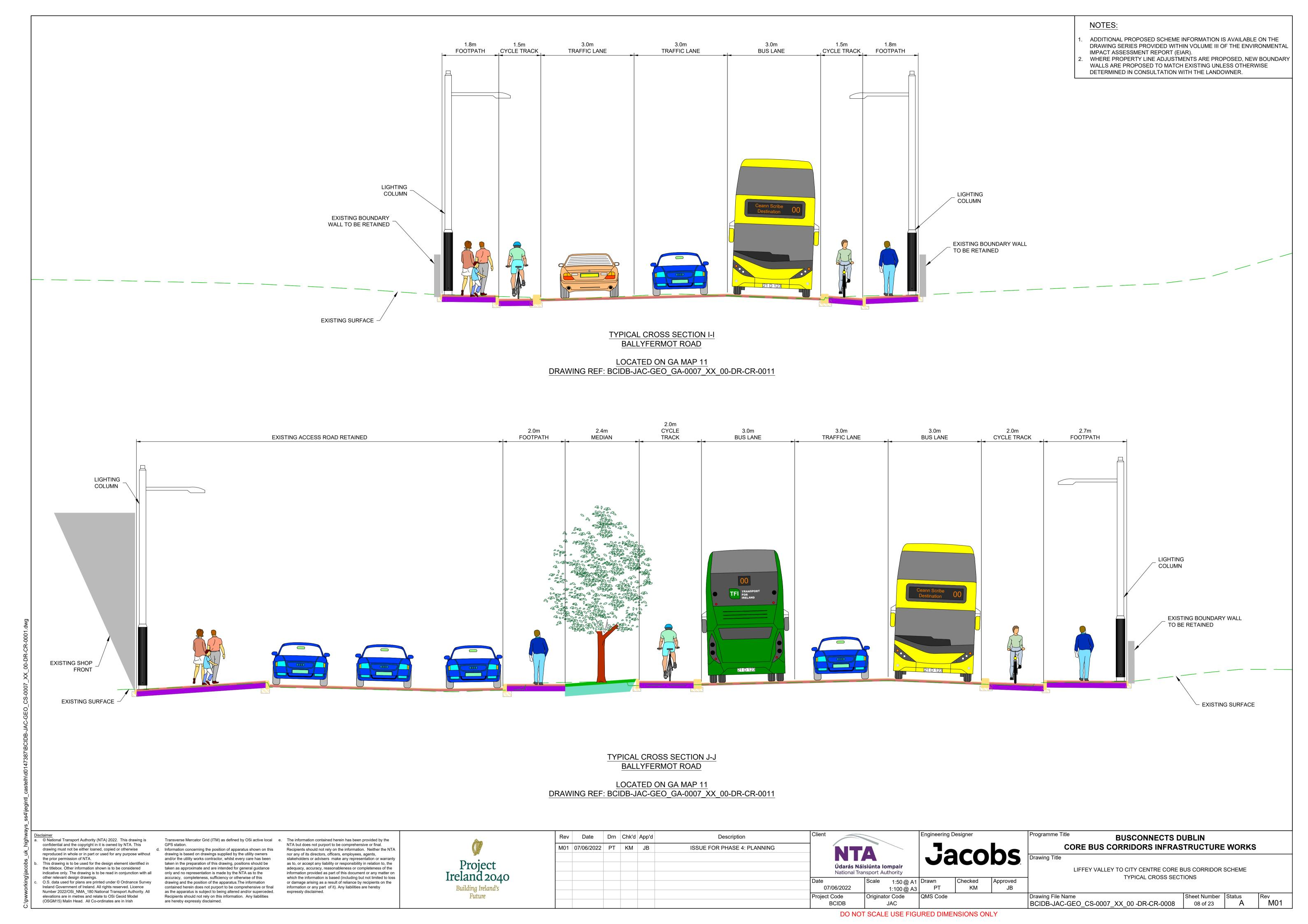
Checked Approved PT KM 1:100 @ A3

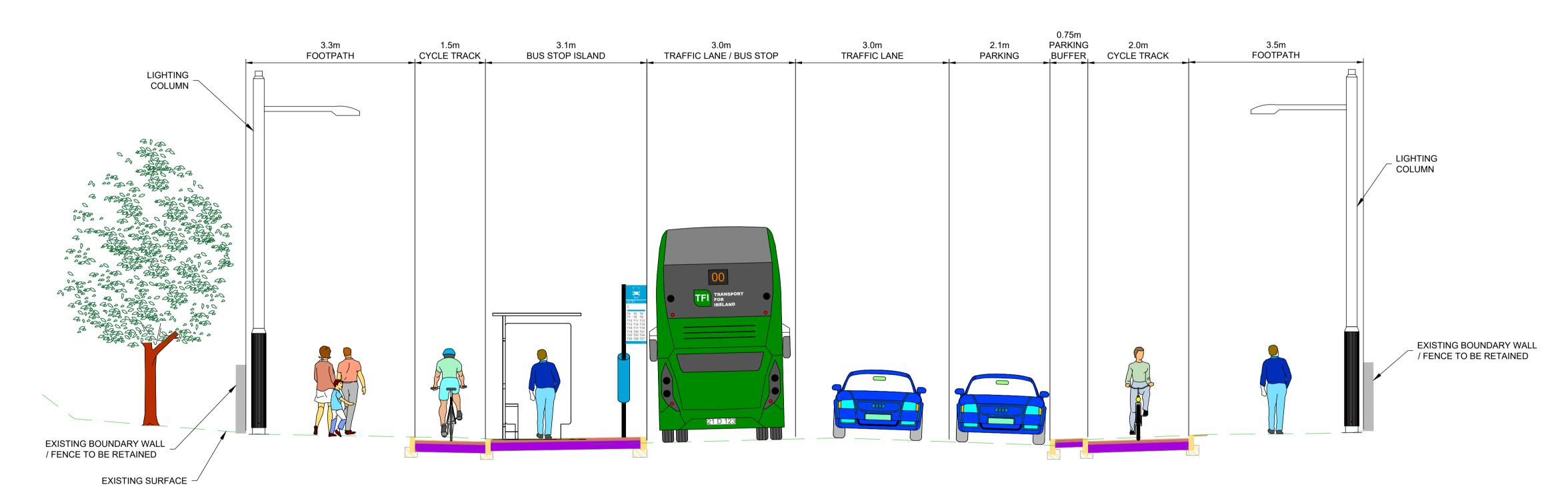
BUSCONNECTS DUBLIN CORE BUS CORRIDORS INFRASTRUCTURE WORKS LIFFEY VALLEY TO CITY CENTRE CORE BUS CORRIDOR SCHEME TYPICAL CROSS SECTIONS Drawing File Name Sheet Number | Status

07 of 23

BCIDB-JAC-GEO CS-0007 XX 00 -DR-CR-0007

Originator Code





TYPICAL CROSS SECTION K-K KYLEMORE ROAD

LOCATED ON GA MAP 12 DRAWING REF: BCIDB-JAC-GEO_GA-0007_XX_00-DR-CR-0012

ADDITIONAL PROPOSED SCHEME INFORMATION IS AVAILABLE ON THE DRAWING SERIES PROVIDED WITHIN VOLUME III OF THE ENVIRONMENTAL

IMPACT ASSESSMENT REPORT (EIAR). WHERE PROPERTY LINE ADJUSTMENTS ARE PROPOSED, NEW BOUNDARY WALLS ARE PROPOSED TO MATCH EXISTING UNLESS OTHERWISE DETERMINED IN CONSULTATION WITH THE LANDOWNER.

Disclaimer
a. © National Transport Authority (NTA) 2022. This drawing is confidential and the copyright in it is owned by NTA. This drawing must not be either loaned, copied or otherwise reproduced in whole or in part or used for any purpose without the prior permission of NTA. This drawing is to be used for the design element identified in

the titlebox. Other information shown is to be considered indicative only. The drawing is to be read in conjunction with all other relevant design drawings. O.S. data used for plans are printed under © Ordnance Survey Ireland Government of Ireland. All rights reserved. Licence Number 2022/OSi_NMA_180 National Transport Authority. All elevations are in metres and relate to OSi Geoid Model (OSGM15) Malin Head. All Co-ordinates are in Irish

Transverse Mercator Grid (ITM) as defined by OSi active local e. The information contained herein has been provided by the GPS station. d. Information concerning the position of apparatus shown on this drawing is based on drawings supplied by the utility owners

and/or the utility works contractor, whilst every care has been taken in the preparation of this drawing, positions should be taken as approximate and are intended for general guidance only and no representation is made by the NTA as to the accuracy, completeness, sufficiency or otherwise of this drawing and the position of the apparatus. The information contained herein does not purport to be comprehensive or final as the apparatus is subject to being altered and/or superceded. Recipients should not rely on this information. Any liabilities

are hereby expressly disclaimed.

NTA but does not purport to be comprehensive or final. Recipients should not rely on the information. Neither the NTA nor any of its directors, officers, employees, agents, stakeholders or advisers make any representation or warranty as to, or accept any liability or responsibility in relation to, the adequacy, accuracy, reasonableness or completeness of the information provided as part of this document or any matter on which the information is based (including but not limited to loss or damage arising as a result of reliance by recipients on the information or any part of it). Any liabilities are hereby expressly disclaimed.



Client	Description	App'd	Chk'd	Drn	Date	Rev
N	ISSUE FOR PHASE 4: PLANNING	JB	KM	PT	07/06/2022	M01
Údará Natior						
Date 07/06/2022						
Project Code						

Údarás Náisiúnta Iompair National Transport Authority Scale 1:50 @ A1 Drawn Checked Approved 07/06/2022 PT KM 1:100 @ A3

QMS Code

Drawing File Name

BUSCONNECTS DUBLIN CORE BUS CORRIDORS INFRASTRUCTURE WORKS

Sheet Number | Status

09 of 23

LIFFEY VALLEY TO CITY CENTRE CORE BUS CORRIDOR SCHEME TYPICAL CROSS SECTIONS

BCIDB-JAC-GEO CS-0007_XX_00 -DR-CR-0009

DO NOT SCALE USE FIGURED DIMENSIONS ONLY

TYPICAL CROSS SECTION L-L BALLYFERMOT ROAD

LOCATED ON GA MAP 13 DRAWING REF: BCIDB-JAC-GEO_GA-0007_XX_00-DR-CR-0013

ADDITIONAL PROPOSED SCHEME INFORMATION IS AVAILABLE ON THE DRAWING SERIES PROVIDED WITHIN VOLUME III OF THE ENVIRONMENTAL

IMPACT ASSESSMENT REPORT (EIAR). WHERE PROPERTY LINE ADJUSTMENTS ARE PROPOSED, NEW BOUNDARY WALLS ARE PROPOSED TO MATCH EXISTING UNLESS OTHERWISE DETERMINED IN CONSULTATION WITH THE LANDOWNER.

Disclaimer
a. © National Transport Authority (NTA) 2022. This drawing is confidential and the copyright in it is owned by NTA. This drawing must not be either loaned, copied or otherwise reproduced in whole or in part or used for any purpose without the prior permission of NTA. This drawing is to be used for the design element identified in

the titlebox. Other information shown is to be considered indicative only. The drawing is to be read in conjunction with all other relevant design drawings. O.S. data used for plans are printed under © Ordnance Survey Ireland Government of Ireland. All rights reserved. Licence Number 2022/OSi_NMA_180 National Transport Authority. All elevations are in metres and relate to OSi Geoid Model (OSGM15) Malin Head. All Co-ordinates are in Irish

Transverse Mercator Grid (ITM) as defined by OSi active local e. The information contained herein has been provided by the GPS station. d. Information concerning the position of apparatus shown on this drawing is based on drawings supplied by the utility owners

are hereby expressly disclaimed.

and/or the utility works contractor, whilst every care has been taken in the preparation of this drawing, positions should be taken as approximate and are intended for general guidance only and no representation is made by the NTA as to the accuracy, completeness, sufficiency or otherwise of this drawing and the position of the apparatus. The information contained herein does not purport to be comprehensive or final as the apparatus is subject to being altered and/or superceded. Recipients should not rely on this information. Any liabilities

NTA but does not purport to be comprehensive or final. Recipients should not rely on the information. Neither the NTA nor any of its directors, officers, employees, agents, stakeholders or advisers make any representation or warranty as to, or accept any liability or responsibility in relation to, the adequacy, accuracy, reasonableness or completeness of the information provided as part of this document or any matter on which the information is based (including but not limited to loss or damage arising as a result of reliance by recipients on the information or any part of it). Any liabilities are hereby expressly disclaimed.

Project Ireland 2040
-
Building Ireland's
Future

Client	Description	App'd	Chk'd	Drn	Date	Rev
N'	ISSUE FOR PHASE 4: PLANNING	JB	KM	PT	07/06/2022	M01
Údará Nation						
Date 07/06/2022						
Project Code						

Údarás Náisiúnta Iompair National Transport Authority Scale 1:50 @ A1 Drawn

QMS Code

Checked Approved PT KM 1:100 @ A3

BUSCONNECTS DUBLIN CORE BUS CORRIDORS INFRASTRUCTURE WORKS LIFFEY VALLEY TO CITY CENTRE CORE BUS CORRIDOR SCHEME TYPICAL CROSS SECTIONS Drawing File Name Sheet Number | Status BCIDB-JAC-GEO_CS-0007_XX_00 -DR-CR-0010 10 of 23

Originator Code

TYPICAL CROSS SECTION M-M BALLYFERMOT ROAD

LOCATED ON GA MAP 14 DRAWING REF: BCIDB-JAC-GEO_GA-0007_XX_00-DR-CR-0014

Disclaimer a. © National Transport Authority (NTA) 2022. This drawing is confidential and the copyright in it is owned by NTA. This drawing must not be either loaned, copied or otherwise reproduced in whole or in part or used for any purpose without the prior permission of NTA. This drawing is to be used for the design element identified in

the titlebox. Other information shown is to be considered indicative only. The drawing is to be read in conjunction with all other relevant design drawings. O.S. data used for plans are printed under © Ordnance Survey Ireland Government of Ireland. All rights reserved. Licence Number 2022/OSi_NMA_180 National Transport Authority. All elevations are in metres and relate to OSi Geoid Model (OSGM15) Malin Head. All Co-ordinates are in Irish

Transverse Mercator Grid (ITM) as defined by OSi active local e. The information contained herein has been provided by the GPS station. d. Information concerning the position of apparatus shown on this drawing is based on drawings supplied by the utility owners and/or the utility works contractor, whilst every care has been taken in the preparation of this drawing, positions should be taken as approximate and are intended for general guidance only and no representation is made by the NTA as to the

Recipients should not rely on this information. Any liabilities

are hereby expressly disclaimed.

NTA but does not purport to be comprehensive or final. Recipients should not rely on the information. Neither the NTA nor any of its directors, officers, employees, agents, stakeholders or advisers make any representation or warranty as to, or accept any liability or responsibility in relation to, the adequacy, accuracy, reasonableness or completeness of the information provided as part of this document or any matter on which the information is based (including but not limited to loss accuracy, completeness, sufficiency or otherwise of this or damage arising as a result of reliance by recipients on the drawing and the position of the apparatus. The information contained herein does not purport to be comprehensive or final information or any part of it). Any liabilities are hereby as the apparatus is subject to being altered and/or superceded. expressly disclaimed.



Client	Description	App'd	Chk'd	Drn	Date	Rev
N	ISSUE FOR PHASE 4: PLANNING	JB	KM	PT	07/06/2022	M01
Údará						
Nation						
Date 07/06/2022						
Project Code BCIDB						

Údarás Náisiúnta Iompair National Transport Authority Scale 1:50 @ A1 Drawn

QMS Code

Checked Approved PT KM 1:100 @ A3

CORE BUS CORRIDORS INFRASTRUCTURE WORKS

NOTES:

LIFFEY VALLEY TO CITY CENTRE CORE BUS CORRIDOR SCHEME TYPICAL CROSS SECTIONS

IMPACT ASSESSMENT REPORT (EIAR).

Sheet Number Status Drawing File Name BCIDB-JAC-GEO_CS-0007_XX_00 -DR-CR-0011 11 of 23

ADDITIONAL PROPOSED SCHEME INFORMATION IS AVAILABLE ON THE DRAWING SERIES PROVIDED WITHIN VOLUME III OF THE ENVIRONMENTAL

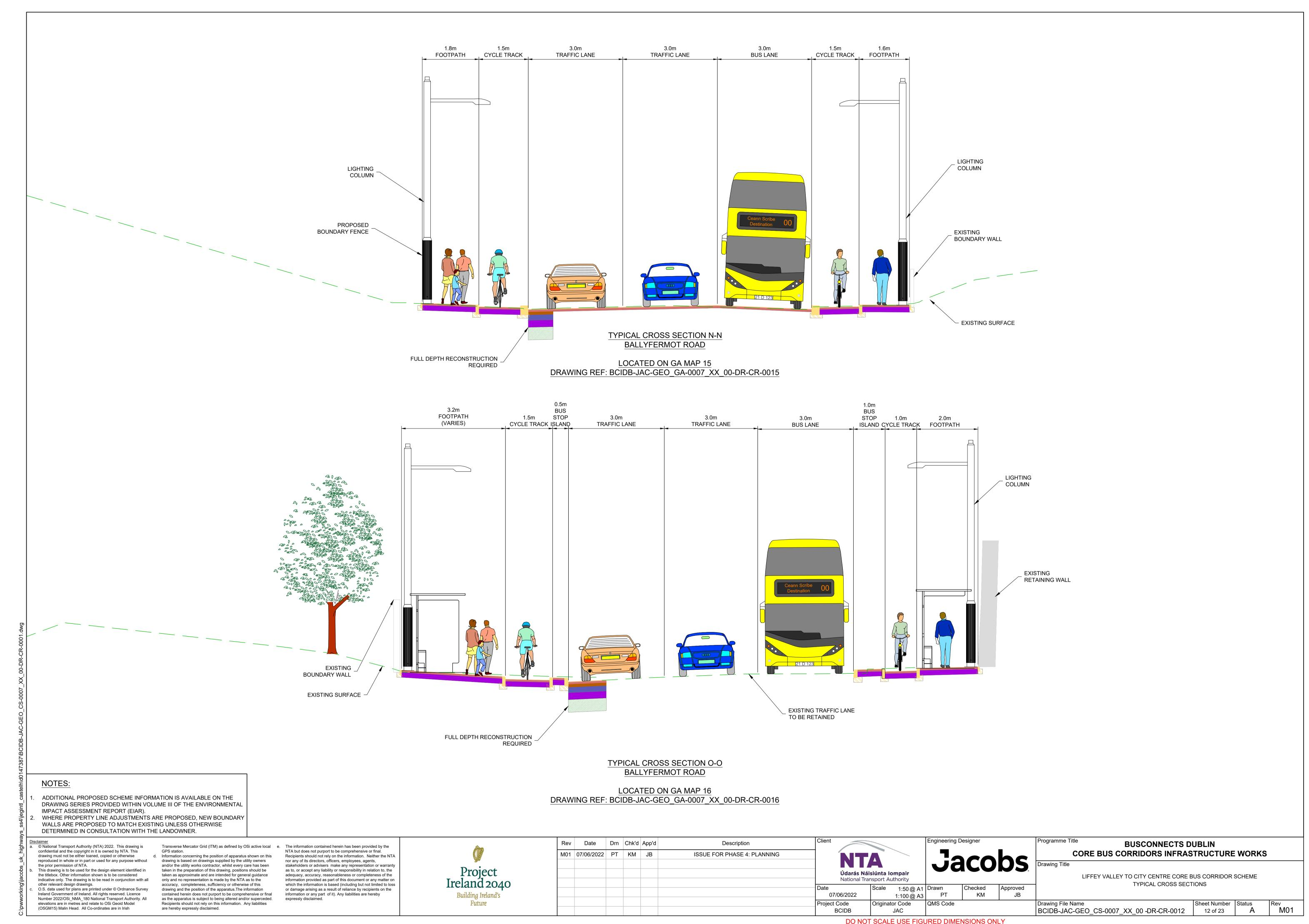
WHERE PROPERTY LINE ADJUSTMENTS ARE PROPOSED, NEW BOUNDARY

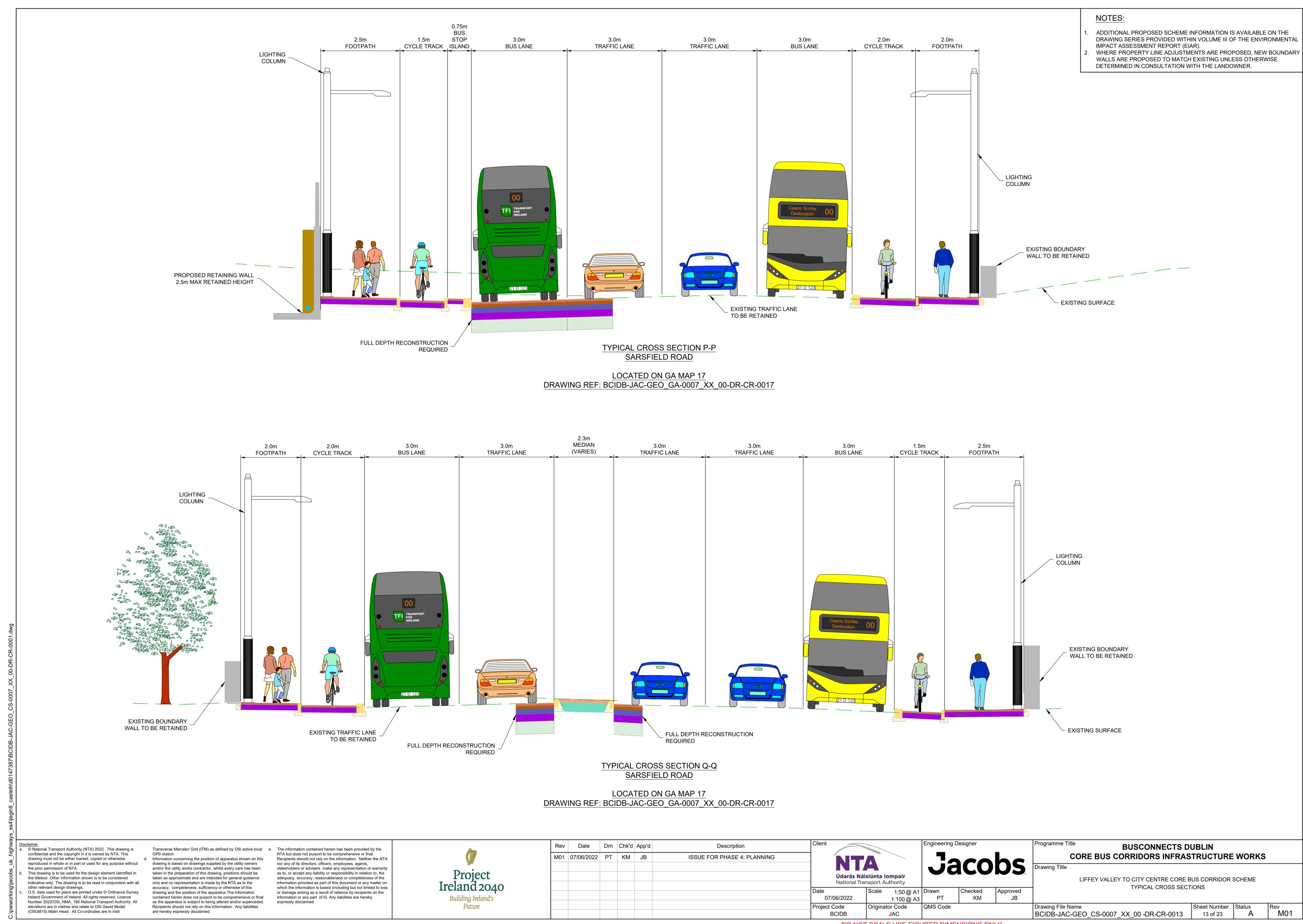
WALLS ARE PROPOSED TO MATCH EXISTING UNLESS OTHERWISE

DETERMINED IN CONSULTATION WITH THE LANDOWNER.

BUSCONNECTS DUBLIN

Originator Code





TYPICAL CROSS SECTION R-R SARSFIELD ROAD

LOCATED ON GA MAP 18 DRAWING REF: BCIDB-JAC-GEO_GA-0007_XX_00-DR-CR-0018

ADDITIONAL PROPOSED SCHEME INFORMATION IS AVAILABLE ON THE DRAWING SERIES PROVIDED WITHIN VOLUME III OF THE ENVIRONMENTAL

IMPACT ASSESSMENT REPORT (EIAR). WHERE PROPERTY LINE ADJUSTMENTS ARE PROPOSED, NEW BOUNDARY WALLS ARE PROPOSED TO MATCH EXISTING UNLESS OTHERWISE DETERMINED IN CONSULTATION WITH THE LANDOWNER.

Disclaimer
a. © National Transport Authority (NTA) 2022. This drawing is confidential and the copyright in it is owned by NTA. This drawing must not be either loaned, copied or otherwise reproduced in whole or in part or used for any purpose without the prior permission of NTA. This drawing is to be used for the design element identified in the titlebox. Other information shown is to be considered

indicative only. The drawing is to be read in conjunction with all other relevant design drawings. O.S. data used for plans are printed under © Ordnance Survey Ireland Government of Ireland. All rights reserved. Licence Number 2022/OSi_NMA_180 National Transport Authority. All elevations are in metres and relate to OSi Geoid Model (OSGM15) Malin Head. All Co-ordinates are in Irish

GPS station. d. Information concerning the position of apparatus shown on this drawing is based on drawings supplied by the utility owners and/or the utility works contractor, whilst every care has been

taken in the preparation of this drawing, positions should be taken as approximate and are intended for general guidance only and no representation is made by the NTA as to the accuracy, completeness, sufficiency or otherwise of this drawing and the position of the apparatus. The information contained herein does not purport to be comprehensive or final as the apparatus is subject to being altered and/or superceded. Recipients should not rely on this information. Any liabilities

are hereby expressly disclaimed.

Transverse Mercator Grid (ITM) as defined by OSi active local e. The information contained herein has been provided by the NTA but does not purport to be comprehensive or final. Recipients should not rely on the information. Neither the NTA nor any of its directors, officers, employees, agents, stakeholders or advisers make any representation or warranty as to, or accept any liability or responsibility in relation to, the adequacy, accuracy, reasonableness or completeness of the information provided as part of this document or any matter on which the information is based (including but not limited to loss or damage arising as a result of reliance by recipients on the information or any part of it). Any liabilities are hereby expressly disclaimed.



nt	Description	App'd	Chk'd	Drn	Date	Rev
N'	ISSUE FOR PHASE 4: PLANNING	JB	KM	PT	07/06/2022	M01
Údará Nation						
e 07/06/2022						
ect Code						

Údarás Náisiúnta Iompair National Transport Authority Scale 1:50 @ A1 Drawn

PT

QMS Code

Checked Approved

KM

CORE BUS CORRIDORS INFRASTRUCTURE WORKS LIFFEY VALLEY TO CITY CENTRE CORE BUS CORRIDOR SCHEME

BUSCONNECTS DUBLIN

Sheet Number | Status

14 of 23

TYPICAL CROSS SECTIONS Drawing File Name

BCIDB-JAC-GEO_CS-0007_XX_00 -DR-CR-0014

1:100 @ A3

Originator Code

TYPICAL CROSS SECTION S-S **GRATTAN CRESCENT**

LOCATED ON GA MAP 20 DRAWING REF: BCIDB-JAC-GEO GA-0007 XX 00-DR-CR-0020

ADDITIONAL PROPOSED SCHEME INFORMATION IS AVAILABLE ON THE DRAWING SERIES PROVIDED WITHIN VOLUME III OF THE ENVIRONMENTAL

IMPACT ASSESSMENT REPORT (EIAR). WHERE PROPERTY LINE ADJUSTMENTS ARE PROPOSED, NEW BOUNDARY WALLS ARE PROPOSED TO MATCH EXISTING UNLESS OTHERWISE DETERMINED IN CONSULTATION WITH THE LANDOWNER.

Disclaimer
a. © National Transport Authority (NTA) 2022. This drawing is confidential and the copyright in it is owned by NTA. This drawing must not be either loaned, copied or otherwise reproduced in whole or in part or used for any purpose without the prior permission of NTA. This drawing is to be used for the design element identified in the titlebox. Other information shown is to be considered

indicative only. The drawing is to be read in conjunction with all other relevant design drawings. O.S. data used for plans are printed under © Ordnance Survey Ireland Government of Ireland. All rights reserved. Licence Number 2022/OSi_NMA_180 National Transport Authority. All elevations are in metres and relate to OSi Geoid Model (OSGM15) Malin Head. All Co-ordinates are in Irish

GPS station. d. Information concerning the position of apparatus shown on this drawing is based on drawings supplied by the utility owners and/or the utility works contractor, whilst every care has been taken in the preparation of this drawing, positions should be

are hereby expressly disclaimed.

taken as approximate and are intended for general guidance only and no representation is made by the NTA as to the accuracy, completeness, sufficiency or otherwise of this drawing and the position of the apparatus. The information contained herein does not purport to be comprehensive or final as the apparatus is subject to being altered and/or superceded. Recipients should not rely on this information. Any liabilities

Transverse Mercator Grid (ITM) as defined by OSi active local e. The information contained herein has been provided by the NTA but does not purport to be comprehensive or final. Recipients should not rely on the information. Neither the NTA nor any of its directors, officers, employees, agents, stakeholders or advisers make any representation or warranty as to, or accept any liability or responsibility in relation to, the adequacy, accuracy, reasonableness or completeness of the information provided as part of this document or any matter on which the information is based (including but not limited to loss or damage arising as a result of reliance by recipients on the information or any part of it). Any liabilities are hereby expressly disclaimed.



Client	Description	App'd	Chk'd	Drn	Date	Rev
N	ISSUE FOR PHASE 4: PLANNING	JB	KM	PT	07/06/2022	M01
Údará						
Nation						
Date 07/06/2022						
Project Code						

Údarás Náisiúnta Iompair National Transport Authority Scale 1:50 @ A1 Drawn Checked Approved 07/06/2022 PT KM 1:100 @ A3

QMS Code

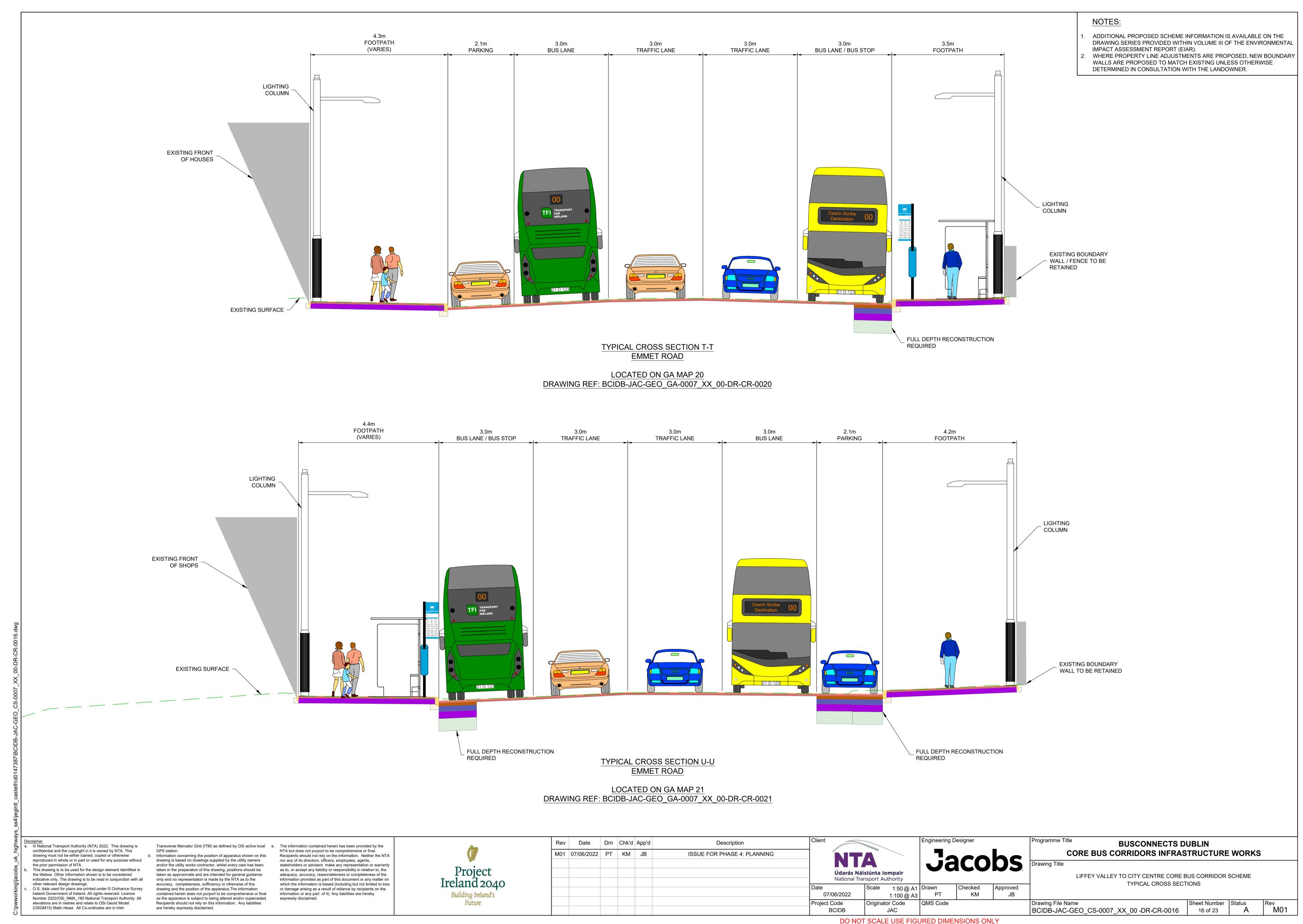
BUSCONNECTS DUBLIN CORE BUS CORRIDORS INFRASTRUCTURE WORKS LIFFEY VALLEY TO CITY CENTRE CORE BUS CORRIDOR SCHEME TYPICAL CROSS SECTIONS

Sheet Number | Status

15 of 23

Drawing File Name

BCIDB-JAC-GEO_CS-0007_XX_00 -DR-CR-0015



TYPICAL CROSS SECTION V-V **EMMET ROAD**

LOCATED ON GA MAP 21 DRAWING REF: BCIDB-JAC-GEO_GA-0007_XX_00-DR-CR-0021

ADDITIONAL PROPOSED SCHEME INFORMATION IS AVAILABLE ON THE DRAWING SERIES PROVIDED WITHIN VOLUME III OF THE ENVIRONMENTAL

IMPACT ASSESSMENT REPORT (EIAR). WHERE PROPERTY LINE ADJUSTMENTS ARE PROPOSED, NEW BOUNDARY WALLS ARE PROPOSED TO MATCH EXISTING UNLESS OTHERWISE DETERMINED IN CONSULTATION WITH THE LANDOWNER.

Disclaimer
a. © National Transport Authority (NTA) 2022. This drawing is confidential and the copyright in it is owned by NTA. This drawing must not be either loaned, copied or otherwise reproduced in whole or in part or used for any purpose without the prior permission of NTA. This drawing is to be used for the design element identified in the titlebox. Other information shown is to be considered

indicative only. The drawing is to be read in conjunction with all other relevant design drawings. O.S. data used for plans are printed under © Ordnance Survey Ireland Government of Ireland. All rights reserved. Licence Number 2022/OSi_NMA_180 National Transport Authority. All elevations are in metres and relate to OSi Geoid Model (OSGM15) Malin Head. All Co-ordinates are in Irish

Transverse Mercator Grid (ITM) as defined by OSi active local e. The information contained herein has been provided by the GPS station. d. Information concerning the position of apparatus shown on this drawing is based on drawings supplied by the utility owners and/or the utility works contractor, whilst every care has been taken in the preparation of this drawing, positions should be

are hereby expressly disclaimed.

taken as approximate and are intended for general guidance only and no representation is made by the NTA as to the accuracy, completeness, sufficiency or otherwise of this drawing and the position of the apparatus. The information contained herein does not purport to be comprehensive or final as the apparatus is subject to being altered and/or superceded. expressly disclaimed. Recipients should not rely on this information. Any liabilities

NTA but does not purport to be comprehensive or final. Recipients should not rely on the information. Neither the NTA nor any of its directors, officers, employees, agents, stakeholders or advisers make any representation or warranty as to, or accept any liability or responsibility in relation to, the adequacy, accuracy, reasonableness or completeness of the information provided as part of this document or any matter on which the information is based (including but not limited to loss or damage arising as a result of reliance by recipients on the information or any part of it). Any liabilities are hereby

Project Ireland 2040
Building Ireland's Future

Client	Description	App'd	Chk'd	Drn	Date	Rev
	ISSUE FOR PHASE 4: PLANNING	JB	KM	PT	07/06/2022	M01
Údará						
Nation						
Date 07/06/2022						
Project Code						

Údarás Náisiúnta Iompair National Transport Authority Scale 1:50 @ A1 Drawn

QMS Code

Checked Approved PT KM 1:100 @ A3

BUSCONNECTS DUBLIN CORE BUS CORRIDORS INFRASTRUCTURE WORKS

LIFFEY VALLEY TO CITY CENTRE CORE BUS CORRIDOR SCHEME TYPICAL CROSS SECTIONS

BCIDB-JAC-GEO_CS-0007_XX_00 -DR-CR-0017

Sheet Number | Status

17 of 23

Drawing File Name

Originator Code

TYPICAL CROSS SECTION W-W **MOUNT BROWN**

LOCATED ON GA MAP 23 DRAWING REF: BCIDB-JAC-GEO_GA-0007_XX_00-DR-CR-0023

- ADDITIONAL PROPOSED SCHEME INFORMATION IS AVAILABLE ON THE DRAWING SERIES PROVIDED WITHIN VOLUME III OF THE ENVIRONMENTAL
- IMPACT ASSESSMENT REPORT (EIAR). WHERE PROPERTY LINE ADJUSTMENTS ARE PROPOSED, NEW BOUNDARY WALLS ARE PROPOSED TO MATCH EXISTING UNLESS OTHERWISE DETERMINED IN CONSULTATION WITH THE LANDOWNER.
- n. © National Transport Authority (NTA) 2022. This drawing is confidential and the copyright in it is owned by NTA. This drawing must not be either loaned, copied or otherwise reproduced in whole or in part or used for any purpose without the prior permission of NTA. This drawing is to be used for the design element identified in the titlebox. Other information shown is to be considered
- indicative only. The drawing is to be read in conjunction with all other relevant design drawings. O.S. data used for plans are printed under © Ordnance Survey Ireland Government of Ireland. All rights reserved. Licence Number 2022/OSi_NMA_180 National Transport Authority. All elevations are in metres and relate to OSi Geoid Model (OSGM15) Malin Head. All Co-ordinates are in Irish
- GPS station. d. Information concerning the position of apparatus shown on this drawing is based on drawings supplied by the utility owners and/or the utility works contractor, whilst every care has been
- taken in the preparation of this drawing, positions should be taken as approximate and are intended for general guidance only and no representation is made by the NTA as to the accuracy, completeness, sufficiency or otherwise of this drawing and the position of the apparatus. The information contained herein does not purport to be comprehensive or final as the apparatus is subject to being altered and/or superceded. Recipients should not rely on this information. Any liabilities

are hereby expressly disclaimed.

Transverse Mercator Grid (ITM) as defined by OSi active local e. The information contained herein has been provided by the NTA but does not purport to be comprehensive or final. Recipients should not rely on the information. Neither the NTA nor any of its directors, officers, employees, agents, stakeholders or advisers make any representation or warranty as to, or accept any liability or responsibility in relation to, the adequacy, accuracy, reasonableness or completeness of the information provided as part of this document or any matter on which the information is based (including but not limited to loss or damage arising as a result of reliance by recipients on the information or any part of it). Any liabilities are hereby expressly disclaimed.

Project Ireland 2040
Building Ireland's Future

	Rev	Date	Drn	Chk'd	App'd	Description	Client
	M01	07/06/2022	PT	KM	JB	ISSUE FOR PHASE 4: PLANNING	N'
							Údarás
O							Nationa Date
							07/06/2022
							Project Code

Údarás Náisiúnta Iompair National Transport Authority Scale 1:50 @ A1 Drawn Checked Approved

PT

QMS Code

KM

Drawing File Name

BUSCONNECTS DUBLIN CORE BUS CORRIDORS INFRASTRUCTURE WORKS

Sheet Number | Status

18 of 23

LIFFEY VALLEY TO CITY CENTRE CORE BUS CORRIDOR SCHEME TYPICAL CROSS SECTIONS

BCIDB-JAC-GEO_CS-0007_XX_00 -DR-CR-0018

1:100 @ A3

Originator Code

TYPICAL CROSS SECTION X-X BOW LANE WEST / JAMES'S STREET

LOCATED ON GA MAP 25 DRAWING REF: BCIDB-JAC-GEO GA-0007 XX 00-DR-CR-0025

ADDITIONAL PROPOSED SCHEME INFORMATION IS AVAILABLE ON THE DRAWING SERIES PROVIDED WITHIN VOLUME III OF THE ENVIRONMENTAL

IMPACT ASSESSMENT REPORT (EIAR). WHERE PROPERTY LINE ADJUSTMENTS ARE PROPOSED, NEW BOUNDARY WALLS ARE PROPOSED TO MATCH EXISTING UNLESS OTHERWISE DETERMINED IN CONSULTATION WITH THE LANDOWNER.

n. © National Transport Authority (NTA) 2022. This drawing is confidential and the copyright in it is owned by NTA. This drawing must not be either loaned, copied or otherwise reproduced in whole or in part or used for any purpose without the prior permission of NTA. This drawing is to be used for the design element identified in

the titlebox. Other information shown is to be considered indicative only. The drawing is to be read in conjunction with all other relevant design drawings. O.S. data used for plans are printed under © Ordnance Survey Ireland Government of Ireland. All rights reserved. Licence Number 2022/OSi_NMA_180 National Transport Authority. All elevations are in metres and relate to OSi Geoid Model (OSGM15) Malin Head. All Co-ordinates are in Irish

GPS station. d. Information concerning the position of apparatus shown on this drawing is based on drawings supplied by the utility owners and/or the utility works contractor, whilst every care has been

taken in the preparation of this drawing, positions should be taken as approximate and are intended for general guidance only and no representation is made by the NTA as to the accuracy, completeness, sufficiency or otherwise of this drawing and the position of the apparatus. The information contained herein does not purport to be comprehensive or final as the apparatus is subject to being altered and/or superceded. Recipients should not rely on this information. Any liabilities

are hereby expressly disclaimed.

Transverse Mercator Grid (ITM) as defined by OSi active local e. The information contained herein has been provided by the NTA but does not purport to be comprehensive or final. Recipients should not rely on the information. Neither the NTA nor any of its directors, officers, employees, agents, stakeholders or advisers make any representation or warranty as to, or accept any liability or responsibility in relation to, the adequacy, accuracy, reasonableness or completeness of the information provided as part of this document or any matter on which the information is based (including but not limited to loss or damage arising as a result of reliance by recipients on the information or any part of it). Any liabilities are hereby expressly disclaimed.



lient	Description	App'd	Chk'd	Drn	Date	Rev
N'	ISSUE FOR PHASE 4: PLANNING	JB	KM	PT	07/06/2022	M01
Údará Nation						
ate 07/06/2022						
roject Code						

Údarás Náisiúnta Iompair National Transport Authority Scale 1:50 @ A1 Drawn

PT

QMS Code

1:100 @ A3

Originator Code

07/06/2022

BUSCONNECTS DUBLIN CORE BUS CORRIDORS INFRASTRUCTURE WORKS LIFFEY VALLEY TO CITY CENTRE CORE BUS CORRIDOR SCHEME TYPICAL CROSS SECTIONS Checked Approved KM

Sheet Number | Status

19 of 23

Drawing File Name

DO NOT SCALE USE FIGURED DIMENSIONS ONLY

TYPICAL CROSS SECTION Y-Y JAMES'S STREET

LOCATED ON GA MAP 26 DRAWING REF: BCIDB-JAC-GEO_GA-0007_XX_00-DR-CR-0026

ADDITIONAL PROPOSED SCHEME INFORMATION IS AVAILABLE ON THE DRAWING SERIES PROVIDED WITHIN VOLUME III OF THE ENVIRONMENTAL

IMPACT ASSESSMENT REPORT (EIAR). WHERE PROPERTY LINE ADJUSTMENTS ARE PROPOSED, NEW BOUNDARY WALLS ARE PROPOSED TO MATCH EXISTING UNLESS OTHERWISE DETERMINED IN CONSULTATION WITH THE LANDOWNER.

n. © National Transport Authority (NTA) 2022. This drawing is confidential and the copyright in it is owned by NTA. This drawing must not be either loaned, copied or otherwise reproduced in whole or in part or used for any purpose without the prior permission of NTA. This drawing is to be used for the design element identified in

the titlebox. Other information shown is to be considered indicative only. The drawing is to be read in conjunction with all other relevant design drawings. O.S. data used for plans are printed under © Ordnance Survey Ireland Government of Ireland. All rights reserved. Licence Number 2022/OSi_NMA_180 National Transport Authority. All elevations are in metres and relate to OSi Geoid Model (OSGM15) Malin Head. All Co-ordinates are in Irish

Transverse Mercator Grid (ITM) as defined by OSi active local e. The information contained herein has been provided by the GPS station. d. Information concerning the position of apparatus shown on this drawing is based on drawings supplied by the utility owners and/or the utility works contractor, whilst every care has been taken in the preparation of this drawing, positions should be

are hereby expressly disclaimed.

RETAINED

taken as approximate and are intended for general guidance only and no representation is made by the NTA as to the accuracy, completeness, sufficiency or otherwise of this drawing and the position of the apparatus. The information contained herein does not purport to be comprehensive or final as the apparatus is subject to being altered and/or superceded. expressly disclaimed. Recipients should not rely on this information. Any liabilities

NTA but does not purport to be comprehensive or final. Recipients should not rely on the information. Neither the NTA nor any of its directors, officers, employees, agents, stakeholders or advisers make any representation or warranty as to, or accept any liability or responsibility in relation to, the adequacy, accuracy, reasonableness or completeness of the information provided as part of this document or any matter on which the information is based (including but not limited to loss or damage arising as a result of reliance by recipients on the information or any part of it). Any liabilities are hereby

Project
Ireland 2040
Building Ireland's
Future

M01 07/06/2022 PT KM JB ISSUE FOR PHASE 4: PLANNING ÚN Date 07/06/
Date 07/06/
Date 07/06/
Date 07/06/
07/06/
Project Cod

Údarás Náisiúnta Iompair National Transport Authority Checked Scale 1:50 @ A1 Drawn 07/06/2022 PT KM 1:100 @ A3

QMS Code

Approved

BUSCONNECTS DUBLIN CORE BUS CORRIDORS INFRASTRUCTURE WORKS

LIFFEY VALLEY TO CITY CENTRE CORE BUS CORRIDOR SCHEME TYPICAL CROSS SECTIONS

Drawing File Name Sheet Number | Status BCIDB-JAC-GEO_CS-0007_XX_00 -DR-CR-0020 20 of 23

TYPICAL CROSS SECTION Z-Z THOMAS STREET

LOCATED ON GA MAP 27 DRAWING REF: BCIDB-JAC-GEO_GA-0007_XX_00-DR-CR-0027

ADDITIONAL PROPOSED SCHEME INFORMATION IS AVAILABLE ON THE DRAWING SERIES PROVIDED WITHIN VOLUME III OF THE ENVIRONMENTAL

IMPACT ASSESSMENT REPORT (EIAR). WHERE PROPERTY LINE ADJUSTMENTS ARE PROPOSED, NEW BOUNDARY WALLS ARE PROPOSED TO MATCH EXISTING UNLESS OTHERWISE DETERMINED IN CONSULTATION WITH THE LANDOWNER.

a. © National Transport Authority (NTA) 2022. This drawing is confidential and the copyright in it is owned by NTA. This drawing must not be either loaned, copied or otherwise reproduced in whole or in part or used for any purpose without the prior permission of NTA. This drawing is to be used for the design element identified in

the titlebox. Other information shown is to be considered indicative only. The drawing is to be read in conjunction with all other relevant design drawings. O.S. data used for plans are printed under © Ordnance Survey Ireland Government of Ireland. All rights reserved. Licence Number 2022/OSi_NMA_180 National Transport Authority. All elevations are in metres and relate to OSi Geoid Model (OSGM15) Malin Head. All Co-ordinates are in Irish

Transverse Mercator Grid (ITM) as defined by OSi active local e. The information contained herein has been provided by the GPS station. d. Information concerning the position of apparatus shown on this drawing is based on drawings supplied by the utility owners and/or the utility works contractor, whilst every care has been taken in the preparation of this drawing, positions should be

are hereby expressly disclaimed.

taken as approximate and are intended for general guidance only and no representation is made by the NTA as to the accuracy, completeness, sufficiency or otherwise of this drawing and the position of the apparatus. The information contained herein does not purport to be comprehensive or final as the apparatus is subject to being altered and/or superceded. expressly disclaimed. Recipients should not rely on this information. Any liabilities

NTA but does not purport to be comprehensive or final. Recipients should not rely on the information. Neither the NTA nor any of its directors, officers, employees, agents, stakeholders or advisers make any representation or warranty as to, or accept any liability or responsibility in relation to, the adequacy, accuracy, reasonableness or completeness of the information provided as part of this document or any matter on which the information is based (including but not limited to loss or damage arising as a result of reliance by recipients on the information or any part of it). Any liabilities are hereby

RETAINED



Rev	Date	Drn	Chk'd	App'd	Description	Client
M01	07/06/2022	PT	KM	JB	ISSUE FOR PHASE 4: PLANNING	N
						Údará Natior
						Date 07/06/2022
						Project Code

ent			Engineering Designer		
			_		_
NT	NTA		Ja	cobs	
Údarás Nái:	siúnta lo	mpair			
National Tran	nsport Au	ithority			
ate	Scale	1:50 @ A1	Drawn	Checked	Approved
07/06/2022		1:100 @ A3	PT	KM	JB

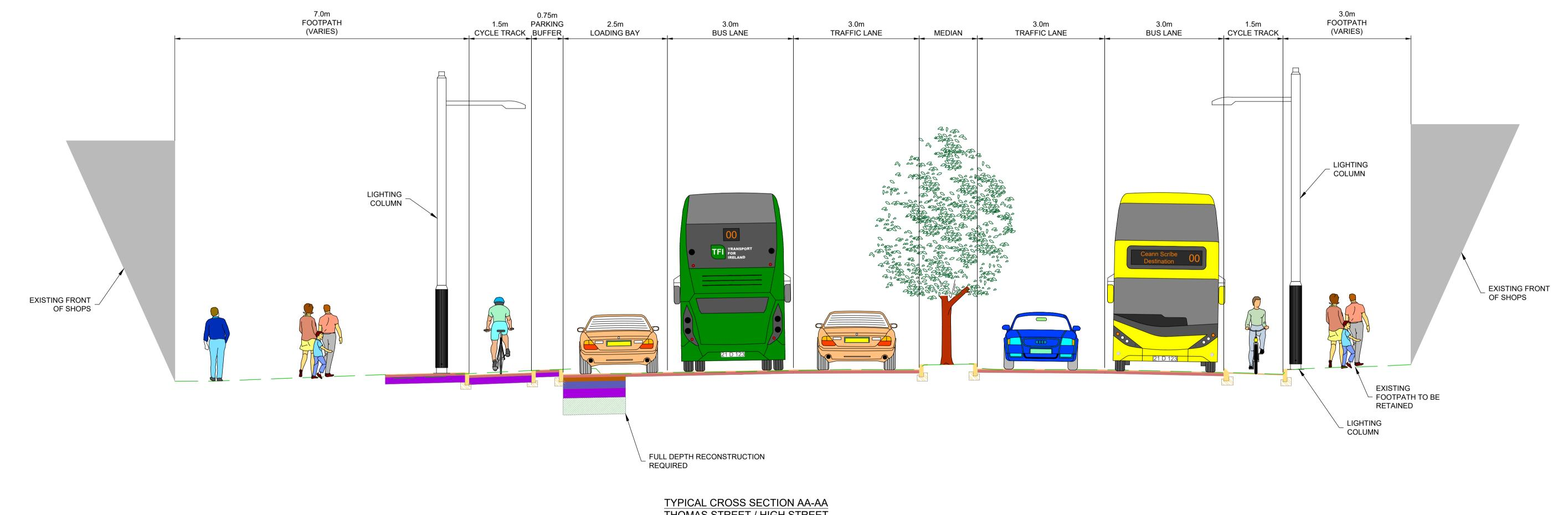
Drawing Title

CORE BUS CORRIDORS INFRASTRUCTURE WORKS LIFFEY VALLEY TO CITY CENTRE CORE BUS CORRIDOR SCHEME TYPICAL CROSS SECTIONS

BUSCONNECTS DUBLIN

Drawing File Name Sheet Number | Status BCIDB-JAC-GEO_CS-0007_XX_00 -DR-CR-0021 21 of 23

1:100 @ A3



THOMAS STREET / HIGH STREET

LOCATED ON GA MAP 28 DRAWING REF: BCIDB-JAC-GEO_GA-0007_XX_00-DR-CR-0028

ADDITIONAL PROPOSED SCHEME INFORMATION IS AVAILABLE ON THE DRAWING SERIES PROVIDED WITHIN VOLUME III OF THE ENVIRONMENTAL

IMPACT ASSESSMENT REPORT (EIAR). WHERE PROPERTY LINE ADJUSTMENTS ARE PROPOSED, NEW BOUNDARY WALLS ARE PROPOSED TO MATCH EXISTING UNLESS OTHERWISE DETERMINED IN CONSULTATION WITH THE LANDOWNER.

Disclaimer
a. © National Transport Authority (NTA) 2022. This drawing is confidential and the copyright in it is owned by NTA. This drawing must not be either loaned, copied or otherwise reproduced in whole or in part or used for any purpose without the prior permission of NTA. This drawing is to be used for the design element identified in the titlebox. Other information shown is to be considered

indicative only. The drawing is to be read in conjunction with all other relevant design drawings. O.S. data used for plans are printed under © Ordnance Survey Ireland Government of Ireland. All rights reserved. Licence Number 2022/OSi_NMA_180 National Transport Authority. All elevations are in metres and relate to OSi Geoid Model (OSGM15) Malin Head. All Co-ordinates are in Irish

GPS station. d. Information concerning the position of apparatus shown on this drawing is based on drawings supplied by the utility owners and/or the utility works contractor, whilst every care has been taken in the preparation of this drawing, positions should be

are hereby expressly disclaimed.

taken as approximate and are intended for general guidance only and no representation is made by the NTA as to the accuracy, completeness, sufficiency or otherwise of this drawing and the position of the apparatus. The information contained herein does not purport to be comprehensive or final as the apparatus is subject to being altered and/or superceded. expressly disclaimed. Recipients should not rely on this information. Any liabilities

Transverse Mercator Grid (ITM) as defined by OSi active local e. The information contained herein has been provided by the NTA but does not purport to be comprehensive or final. Recipients should not rely on the information. Neither the NTA nor any of its directors, officers, employees, agents, stakeholders or advisers make any representation or warranty as to, or accept any liability or responsibility in relation to, the adequacy, accuracy, reasonableness or completeness of the information provided as part of this document or any matter on which the information is based (including but not limited to loss or damage arising as a result of reliance by recipients on the information or any part of it). Any liabilities are hereby

Project Ireland 2040	
Building Ireland's	
Future	

Client	Description	App'd	Chk'd	Drn	Date	Rev
N'	ISSUE FOR PHASE 4: PLANNING	JB	KM	PT	07/06/2022	M01
Údará						
Nation						
Date 07/06/2022						
Project Code						

Údarás Náisiúnta Iompair National Transport Authority Scale 1:50 @ A1 Drawn

QMS Code

Checked Approved PT KM 1:100 @ A3

BUSCONNECTS DUBLIN CORE BUS CORRIDORS INFRASTRUCTURE WORKS LIFFEY VALLEY TO CITY CENTRE CORE BUS CORRIDOR SCHEME TYPICAL CROSS SECTIONS

BCIDB-JAC-GEO CS-0007_XX_00 -DR-CR-0022

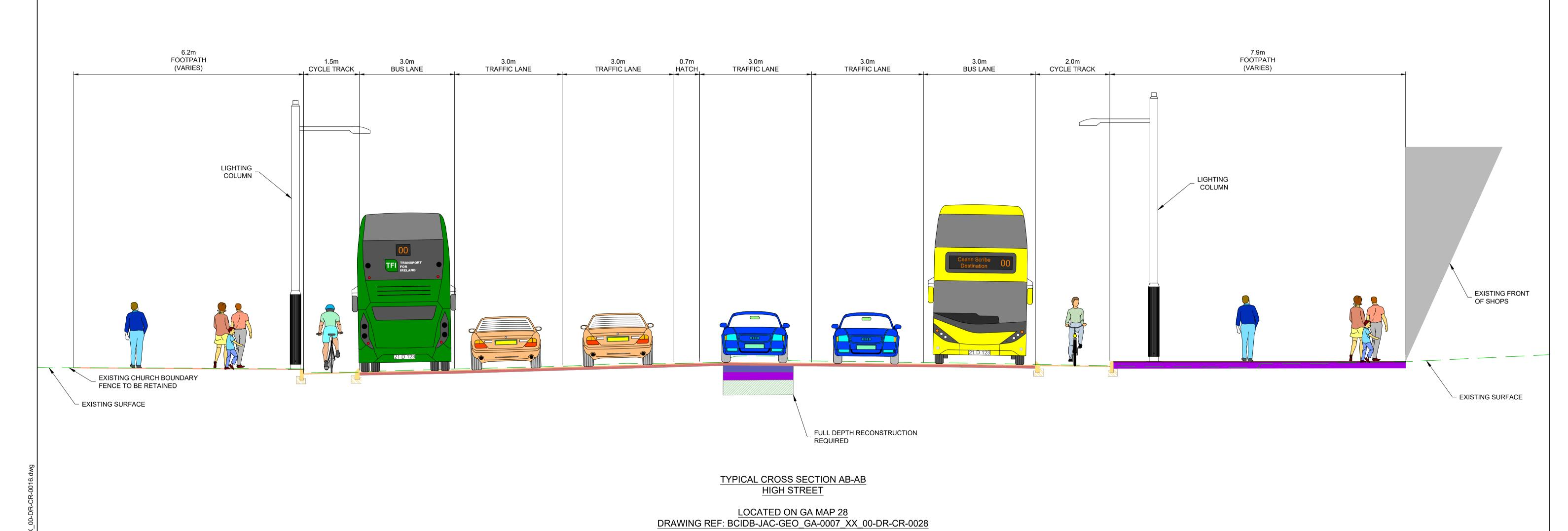
Sheet Number | Status

22 of 23

Drawing File Name

DO NOT SCALE USE FIGURED DIMENSIONS ONLY

Originator Code



Rev Date Drn Chk'd App'd

M01 07/06/2022 PT KM JB

Description

ISSUE FOR PHASE 4: PLANNING

or damage arising as a result of reliance by recipients on the information or any part of it). Any liabilities are hereby expressly disclaimed.

NTA but does not purport to be comprehensive or final.

nor any of its directors, officers, employees, agents,

Recipients should not rely on the information. Neither the NTA

stakeholders or advisers make any representation or warranty

as to, or accept any liability or responsibility in relation to, the

adequacy, accuracy, reasonableness or completeness of the

information provided as part of this document or any matter on which the information is based (including but not limited to loss

Transverse Mercator Grid (ITM) as defined by OSi active local e. The information contained herein has been provided by the

ADDITIONAL PROPOSED SCHEME INFORMATION IS AVAILABLE ON THE DRAWING SERIES PROVIDED WITHIN VOLUME III OF THE ENVIRONMENTAL

WHERE PROPERTY LINE ADJUSTMENTS ARE PROPOSED, NEW BOUNDARY

GPS station.

d. Information concerning the position of apparatus shown on this

drawing is based on drawings supplied by the utility owners

and/or the utility works contractor, whilst every care has been

taken in the preparation of this drawing, positions should be

taken as approximate and are intended for general guidance

contained herein does not purport to be comprehensive or final

as the apparatus is subject to being altered and/or superceded.

Recipients should not rely on this information. Any liabilities

are hereby expressly disclaimed.

only and no representation is made by the NTA as to the

accuracy, completeness, sufficiency or otherwise of this

drawing and the position of the apparatus. The information

WALLS ARE PROPOSED TO MATCH EXISTING UNLESS OTHERWISE

DETERMINED IN CONSULTATION WITH THE LANDOWNER.

IMPACT ASSESSMENT REPORT (EIAR).

n. © National Transport Authority (NTA) 2022. This drawing is

confidential and the copyright in it is owned by NTA. This

reproduced in whole or in part or used for any purpose without

This drawing is to be used for the design element identified in

indicative only. The drawing is to be read in conjunction with all other relevant design drawings.

O.S. data used for plans are printed under © Ordnance Survey

Number 2022/OSi_NMA_180 National Transport Authority. All

Ireland Government of Ireland. All rights reserved. Licence

elevations are in metres and relate to OSi Geoid Model

(OSGM15) Malin Head. All Co-ordinates are in Irish

the titlebox. Other information shown is to be considered

drawing must not be either loaned, copied or otherwise

the prior permission of NTA.

PT

QMS Code

1:50 @ A1 Drawn

1:100 @ A3

Originator Code

Checked

KM

Approved

Drawing File Name

BCIDB-JAC-GEO_CS-0007_XX_00 -DR-CR-0023

Údarás Náisiúnta Iompair

National Transport Authority

07/06/2022

Project Code

BUSCONNECTS DUBLIN

CORE BUS CORRIDORS INFRASTRUCTURE WORKS

LIFFEY VALLEY TO CITY CENTRE CORE BUS CORRIDOR SCHEME

TYPICAL CROSS SECTIONS

Sheet Number Status

23 of 23